




# **Five-Year Housing Strategy**

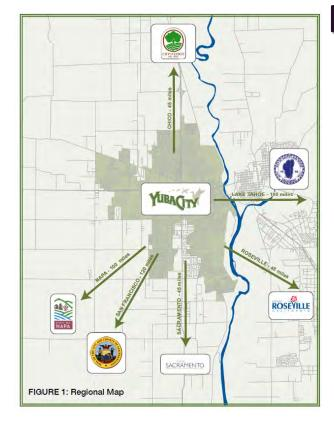


# Yuba City Future Foundations: A Residential Building Guide

# Background



- 2004 991 SFR Permits Issued
- 2014 50 SFR Permits Issued, 10 Multi-Family
- 2015 45 SFR Permits Issued
- 2016 47 SFR Permits Issued
- 2017 38 SFR Permits Issued



### **Regional Setting**

- Ideally Located
- Small Town Atmosphere
- Agriculturally Based



## **Regional Economic Hub**

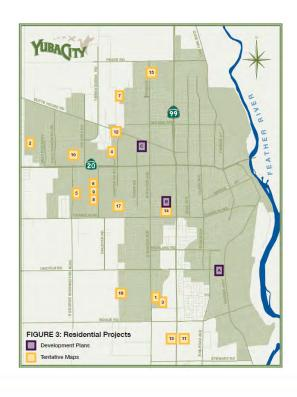


#### Regional Economic Hub

- Commercial/Retail
- Medical
- Cultural
- Entertainment



## **Residential Land Availability**



- 1. Sutter Heritage
- 2. Walnut Park Estates
- 3. Harter Estates North
- 4. Valencia Estates
- 5. Newkom Ranch
- 6. Yuba Crossing
- 7. River's Edge Apartments
- Lincoln East Specific Plan

# **Development Impact Fees**

SFR	
Infrastructure Type	Fee <sup>1</sup> (Jan., 2018)
Water Connection	\$9,100
Wastewater Connection	\$7,115
Impact Fees:	\$32,309
-Yuba City	\$24,930
-Sutter County	\$3,596
-Levee	\$3,783
Total	\$48,524
School District:	
Yuba City Unified -or-	\$2.63 s.for-
Sutter Union High School and Franklin	\$2.63 s.f. (for
Elementary School Districts	both districts)
Building Permit (2,000 s.f. house)	\$1,195
Drainage: Varies depending on location	
<sup>1</sup> As of January 1, 2018.	

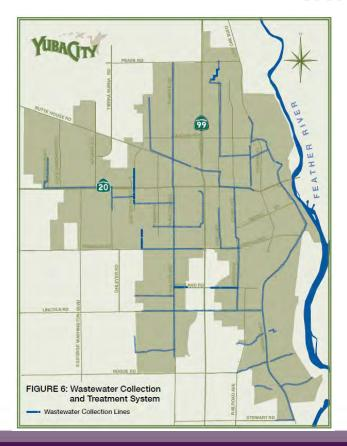
Multi-Family	
Infrastructure Type	Fee <sup>1</sup>
Water Connection	\$1,336
Wastewater Connection	\$6,403
Impact Fees	\$21,639
-Yuba City	\$16,351
-Sutter County	\$2,577
-Levee	\$2,712
Total	\$29,378
School District:	
Yuba City Unified -or-	\$2.63 s.for-
Sutter and Franklin School Districts	\$2.63 s.f.
Building Permit (100 unit complex, 950 s.f. unit)	\$1,266
Drainage: Varies depending on location	
<sup>1</sup> As of January 1, 2018.	

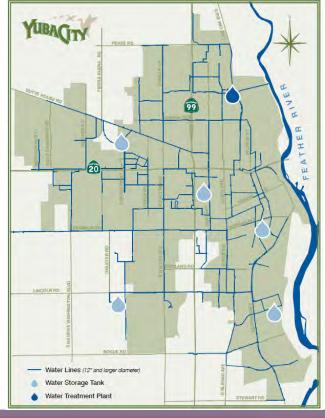
#### **Financing Tool Box**

- Land Secure Financing (CFD, SCIP & BOLD)
- Private Financing
- Private Cost Sharing/Reimbursement Agreement
- Area of Benefit/Zone of Benefit



#### Infrastructure







#### **Action Plan**

- Quarterly Meeting w/ Local Builders & Developers
- Yuba City "Road Show"
- Identify Underdeveloped Infill Property
- Infill Plans
- Encourage Development Adjacent to Utilities
- Phased Improvements
- "Open for Business"

